Welcome and Introductions

Councillor Jerry Kunkler - Chair





Our Councillors

Cllr Jerry Kunkler – Pewsey

Cllr Paul Oatway QPM – Pewsey Vale

Cllr Stuart Wheeler – Burbage and The Bedwyns



2. Apologies for Absence



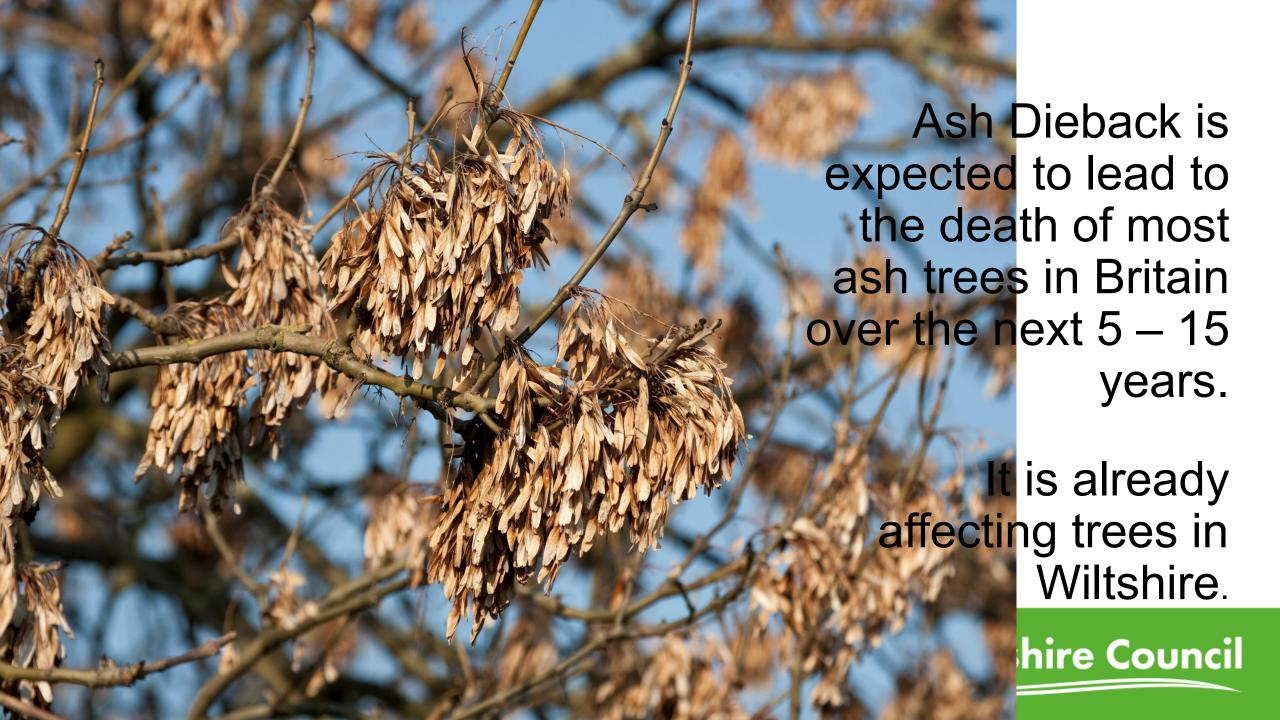
3. Minutes of the meeting held on 28 June 2021

4. Declarations of Interest

5. Chairman's Announcements

Ash Dieback - Video







Ash dieback is a serious public safety issue.

Landowners are responsible for dealing with it on their land.

All landowners need to identify ash trees growing alongside the highway, public rights of way and in public spaces showing signs of this disease and take action.

ire Council



Useful sources of information about ash dieback:



www.wiltshire.gov.uk/r ecreation-trees-forests



www.forestresearch.gov.u



www.treecouncil.org.uk



www.trees.org.uk



www.woodlandtrust.org.uk



Forestry Commission blog



5. Chairman's Announcements

Climate Strategy and Natural Environment Plan Consultation



6. Partner Updates

- Wiltshire Police & PCC Philip Wilkinson
- Dorset &Wiltshire Fire and Rescue Service
- Health
- Older People's Champion and Health & Wellbeing
- Pewsey Community Area Partnership
- Parish Councils



7. Community Engagement Report - Priorities Update

8. Highways – 5 Year Major Maintenance Plan

Diane Ware - Highways



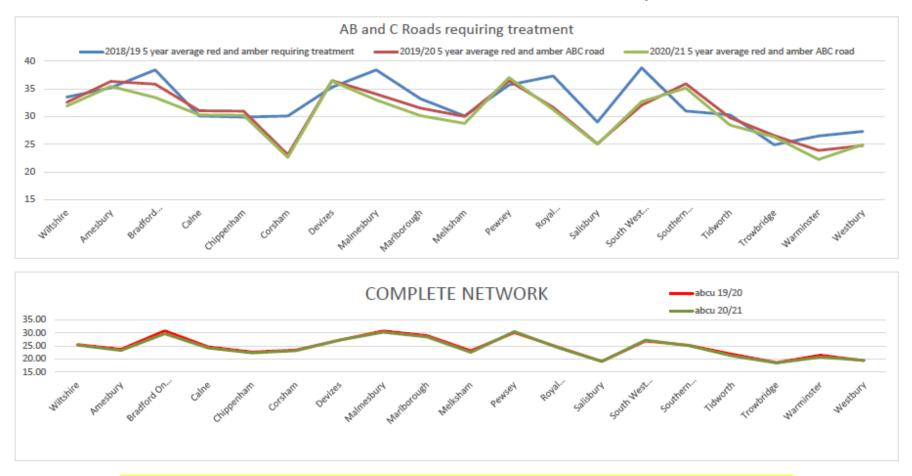
Diane Ware CMgr MCMI, I.Eng FIHE Principal Technical Officer (highways) Highways Assets and Commissioning

5 YEAR MAJOR MAINTENANCE PLAN

Email: diane.ware@wiltshire.gov.uk



TOTAL % OF THE ADOPTED NETWORK REQUIRING MAINTENANCE

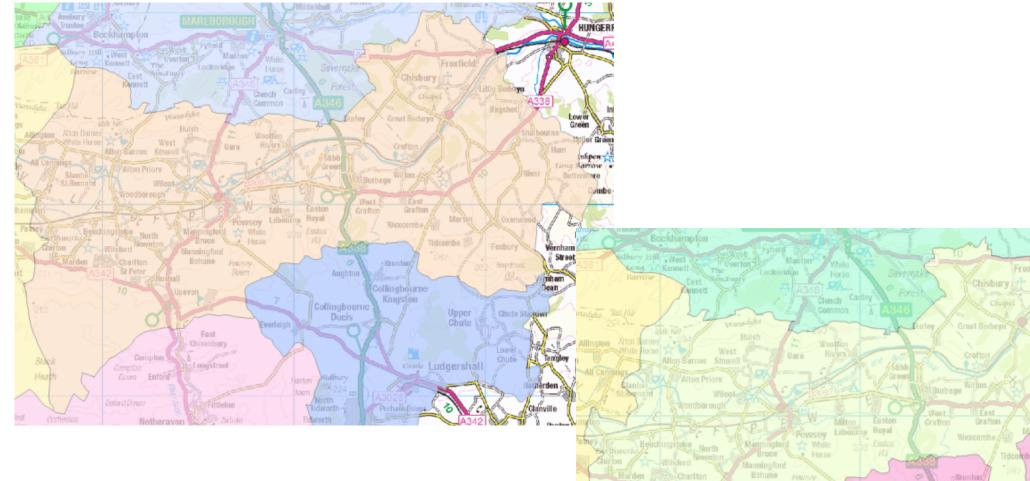


A 5 year average is used to monitor the condition of the network due to the surveying regime of undertaking a 50% network length

The graphs show that even with a deteriorating network the targeted maintenance schemes are generally improving the overall condition of the roads within Wiltshire, a rolling 5 year programme and funding process is designed to allocate resources to those areas with a higher percentage of poor roads based on their network length.

The target is for all area boards to be at the same low level of around 20% of the network requiring some form of maintenance

wmsmre Council



Lower

Collingbourne

Castle Ludgershall

Fast Chisenbury

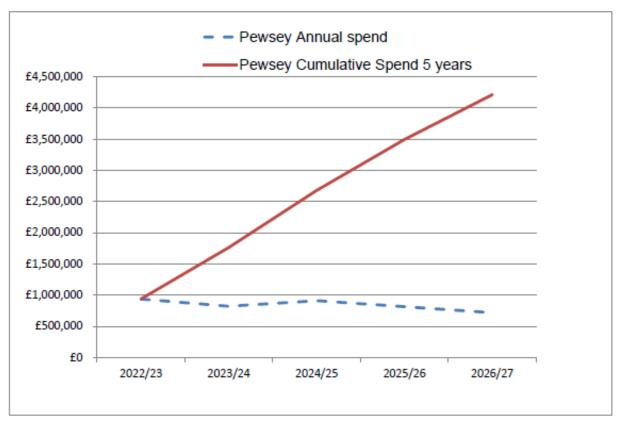
AREA BOARD - CHANGES TO AREA BOUNDARY EFFECTING BUDGET AND SCHEME ALLOCATION ALTERATIONS ON GOING

Spend profile

	Pewsey Annual spend	Pewsey Cumulative Spend 5 years
2022/23	£939,500	£939,500
2023/24	£825,000	£1,764,500
2024/25	£914,000	£2,678,500
2025/26	£817,000	£3,495,500
2026/27	£720,000	£4,215,500
total	£4,215,500	

£3,376,918 average 5 year Wiltshire area board budget

CONDITION 5-year average red and amber requiring treatment	Wiltshire	Pewsey
AB and C roads 2018/19	33.5	35.7
AB and C roads 2019/20	32.57	36.45
AB and C roads 2020/21	31.90	37.05
2019/20 Unclassified	18.50	23.70
2020/21 Unclassified	18.60	24.05



Some schemes have been postponed due to covid issues, i.e. if they are on the route to a vaccination centre or to a key industrial area, these works have been moved to 2022/2023, potential budget issues may mean they are delayed for longer. Works around industrial areas that could effect businesses have also been delayed as to not compound the difficulties of lockdown. The condition table is to be updated, NOTE CHANGES IN YEARLY SPENDS DUE TO BOUNDARY CHANGES

Early intervention carbon savings – New Contracts

Early intervention carbon savings – Preventative Treatments







Scheme Manager Scheme Investigation Form

Scheme No 976334

SCHEME DATA SET: Approved Schemes LOCATION: A345 FROM B3087 HIGH ST TO 40MPH PEWSEY ROAD CLASS: A Class

ASSET: ?

SURVEY: Manual Input

STATUS: Awaiting Review

NORTHING: 160,313.96 EASTING: 416,207.72

INSPECTION NOTES

Treatment Specification

Type: Thick Overlay_Inlay

Stone: ? Material: ? Binder: ? Depth: ? PSV Rating: ? Next Treatment:?

Treatment Surface:? Comments: low bridge

Scheme Detail:

Proposed Treatment:

Length: 580 Width: 0.00 Estimated Costs: £205,800 Area: 0.00

RANKING/SCORE

Rutting: 40.90 3m Profile: 135.07 10m Profile: 100.49 Texture: 13.21 Cracking: 28.23 Ranking: 317.

For Asset Use For Scheme Manager Use

Final Scheme Cost (£)

Construction Records Update:

Scheme Manager Scheme Investigation Form

Scheme No 977237

ASSET: ?

SCHEME DATA SET: Approved Schemes LOCATION: MILL LANE (A338 NW + SW TO JUNC BAGSHOT)

SURVEY: Manual Input

ROAD CLASS: Unclassified

STATUS: Awaiting Review

EASTING: 432,140.69 NORTHING: 165,178.09

Type: Surface Treatment Stone: ? Binder: ? Next Treatment:?

INSPECTION NOTES

Treatment Specification

Material: RACKED

Depth: ?

PSV Rating: ?

Treatment Surface:?

Comments: very narrow in places edge failures and

local patching

Scheme Detail:

Proposed Treatment:

Length: 270 Width: 0.00 Estimated Costs: £49,120 Area: 0.00

RANKING/SCORE

Rutting: 219.33 3m Profile: 108.25 10m Profile: 116.58 Texture: 76.50 Cracking: 49.30 Ranking: 569.

For Scheme Manager Use For Asset Use

Final Scheme Cost:(£) Inspected by : Date :...../...../

Construction Records Update: wmanne council

Wiltshire Council

Search...

Q

Featured links

Coronavirus (COVID-19)
Coronavirus business support grants
My Wiltshire online reporting
Search planning applications
Sign up to our e-newsletter

Adoption

Do something remarkable, change a child's future

Adult care

Helping adults with disabilities, support and social care, information for carers.

Apply for jobs

Information on jobs, employment skills, training and DBS applications

Archives, heritage and conservation

Research your ancestors and the history of Wiltshire towns or parishes

Arts

Art services, resources, funding. Arts health and education and our service database

Business rates

Pay your business rates, apply for business rate relief

Children and young people

We protect, care for and support vulnerable children and young people in the community

Child exploitation and extra familial harm

Help and advice for young people, parer s and professionals, County Lines

Civil emergencies

Advice and contact details in case of an

Courses, qualifications and skills

Includes Wiltshire training, employment and skills

Early years and childcare

Includes jobs and training, information for professionals and free funding

Economic development

Supporting local businesses, partnerships and networking

Environmental protection

Includes noise, air quality, drainage, permits, water and bonfires

Food safety and standards

Includes food business advice, inspections, safety and hygiene courses

<u>Fostering</u>

Make a difference to the life of a local child, every day.

Gypsies and travellers

Information for and about gypsies and travellers.

Health and safety

Includes advice, licences and permits and event safety

Highways

Includes road closures and disruptions, streets and road care and reporting ap

<u>Housing</u>

MCI/Army basing

Discover more about Wiltshire's Military Civilian Integration presence and its communities

Parenting support

Includes information and support for parents

Parking

Includes information on car parks, parking tickets, blue badges, restrictions and permits

Pest control

Pest inspections, treatments, and advice on keeping your home or business pest-free

Planning and building control

Search, submit or comment on planning applications

Public health

Working to improve the wellbeing and quality of life of Wiltshire's population

Recreation

Includes parks, open spaces, countryside, rights of way, travel and tourism

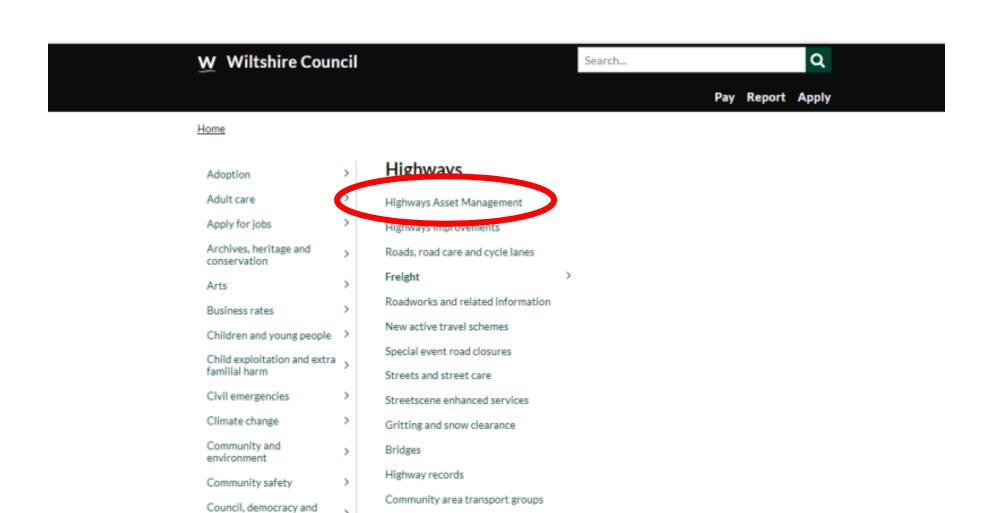
Registration service

Register a birth or death, or arrange a ceremony at your local registration office

Rubbish and recycling

Report an issue or request a new bin. Information on bin collections, chargeable garden waste and recycling centres







Highways Asset Management

The local highway network is vital for businesses and communities, and effective maintenance to ensure its availability is essential to the economic development of the county. Wiltshire Council recognises the importance of maintaining and managing its highway network effectively.

Wiltshire Council is committed to the good management of the highway asset and has been implementing asset management principles for many years. There has been under investment in highways maintenance nationally for many years, but in recent years Wiltshire Council has been making a significant investment in improving the county's roads.

The Council's Policy and Strategy for highway infrastructure maintenance and renewal are contained in the documents below. An annual programme of surfacing and similar work is produced and reported to the Area Boards.

There has been a substantial improvement in the overall condition of the county's road network in the past decade, but it is appreciated there still roads in need of treatment and the need for further investment. The overall condition of Wiltshire's roads compares favourably with the national average and the south-west average road conditions.

Wiltshire Council has identified a resilient network. This comprises the key routes into and through the county, which generally carry the most traffic, and where long term unavailability would be likely to cause serious disruption. These routes are given special consideration in connection with maintenance works and infrastructure renewal.

Downloads

Highways Asset Management Documents

- Wiltshire Council Highways Asset Management Policy [423.1KB]
- Miltshire Council Highways Asset Management Strategy [1.08MB]
- Wiltshire Council Highways Infrastructure Management Plan [1.35MB]
- Wiltshire highways resilient network [2.08MB]
- Wiltshire highways additional funding [851.0KB]
- Recent Highway Works July 2020 [15,3MB]
- Recent Highway Works August 2020 [6.61MB]

Wiltshire Highway Maintenance Programme

- Wiltshire Highway Maintenance Programme 2021-25 [7.24MB]
- Amesbury 2021-2025 [2.33MB]
- Bradford on Avon 2021-2025 [1.8MB]
- Calne 2021-2025 [2.12MB]
- Chippenham 2021-2025 [2.75MB]
- Corsham 2021-2025 [1.59MB]
- Devizes 2021-2025 [1.99MB]
- Malmesbury 2021-2025 [2.21MB]
- Marlborough 2021-2025 [1.82MB]
- Melksham 2021-2025 [1.75MB]
- Pewsey 2021-2025 [2.15MB]
- Royal Wootton Bassett & Cricklade 2021-2025 [2.98MB]
- Salisbury 2021-2025 [2.66MB]
- South West Wiltshire 2021-2025 [2.63MB]
- Southern Wiltshire 2021-2025 [2.02MB]
- ¹ Tidworth 2021-2025 [1.68MB]
- Trowbridge 2021-2025 [2.41MB]
- Warminster 2021-2025 [2.26MB]
- Westbury 2021-2025 [2.07MB]



Downloads

Highways Asset Management Documents

- Miltshire Council Highways Asset Management Policy [423.1KB]
- Miltshire Council Highways Asset Management Strategy [1.08MB]
- Miltshire Council Highways Infrastructure Management Plan [1.35MB]
- Miltshire highways resilient network [2,08MB]
- Wiltshire highways additional funding [851,0KB]
- Recent Highway Works July 2020 [15.3MB]
- Recent Highway Works August 2020 [6,61MB]
- Recent Highway Works September 2020 [10.27MB]
- Recent Highway Works October 2020 [10.09MB]
- Recent Highway Works November 2020 [10.09MB]
- 2 Recent Highway Works December 2020 [8.22MB]
- Recent Highway Works January 2021 [6.85MB]
- Recent Highway Works February 2021 [11.41MB]
- Recent Highway Works March 2021 [6.43MB]
- Recent Highway Works April 2021 [4.21MB]
- __















9. Grants for Local Groups Applications for Community Area Grants



Wiltshire Council

Community Area Grants

- Open Blue Bus £3400 towards the continuation of the service for a further 3 months - Area Board initiative
- Easton Royal Playground Fundraising Group £470 towards waste management – Community Area Grant
- All Cannings Village Hall £4694 towards village hall double glazing windows and doors - Community Area Grant
- Pewsey Community Area Partnership £1800 towards an outdoor festival fun in Pewsey Youth Grant



10. Local highways improvements To consider recommendations from the CATG



Wiltshire Council

11. Urgent Items



Next meeting

29 November 2021



Wiltshire Council